




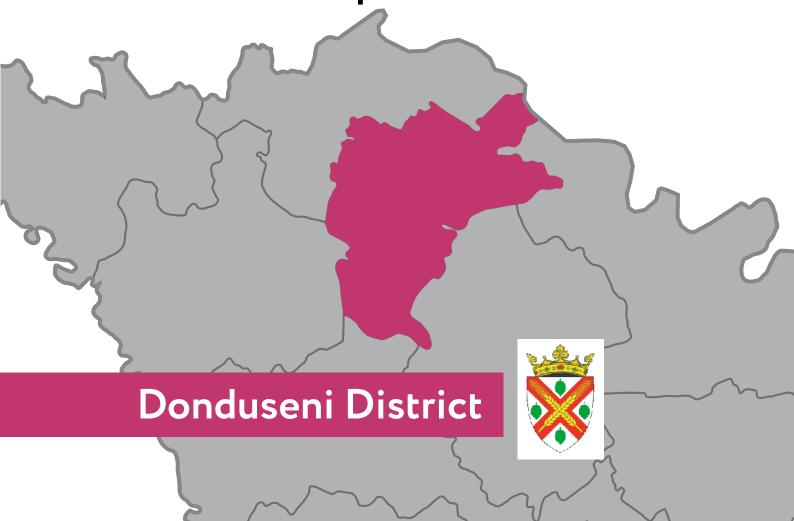
Implemented by



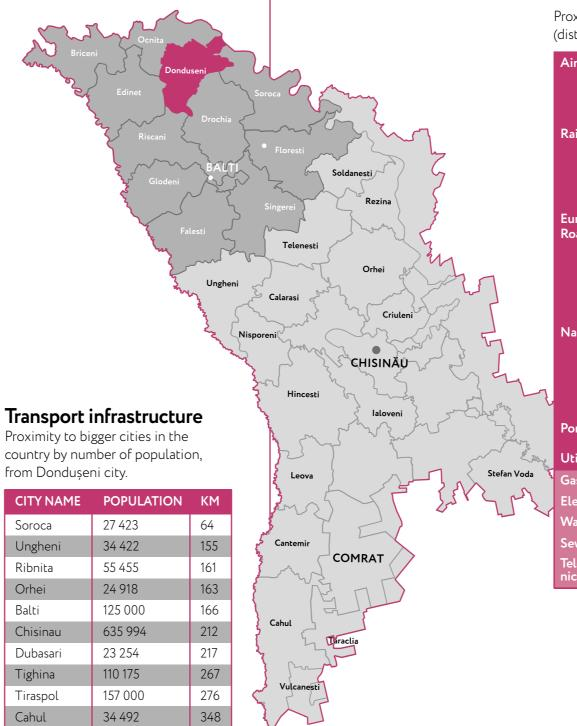


Swiss Agency for Development and Cooperation SDC Agenția Elvețiană pentru Dezvoltare și Cooperare Швейцарское управление по развитию и сотрудничеству

Social-economic profile For investment promotion



Coordinates (City Hall)	48.2373° N, 27.6104° E
Bordering districts	North - Ocnița; North-East - Ukraine; South-East - Soroca; South - Râșcani; West - Edineț.
Administrative Units	 30 settlements, divided into 22 administrative-territorial units of level I: 1 city Donduşeni; 6 communes with 8 villages in composition; 15 villages, which do not belong to any commune.
Resident population, 2018, regional share %	41 719 (4,28 %)
Present population, 1 January 2021, inhabitants	37 115
Land area total: area in km², regional share %	644,1 (6,43 % of the total area of NDR)
Agricultural land	511,74
Localities lands	59,65
Forest Reserves (Forest lands and intended for environmental protection)	52,23
Industrial settlements and other uses (Land for industry, transport, communications and other special purposes)	10,42
Area covered by water	9,58
Rezerve fund	0
Natural resources	Aquatic resources: Rivers: The largest tributary of the Nistru, Răut and its tributaries Cubolta and Cainar. Local water resources are estimated as 49,8 M m³. Solid natural resources: deposition of alluvial sediments (clay, sand, mud). Soil: podzolic, cambic and typical chernozem.
Google map link	Мар



Proximity to key transport routes, airports, and ports (distance from Donduşeni city, km)

(·· ; · · · · · · · · · · · · · · · · ·
Airport	 1 57 km Bălți-Leadoveni International Airport, Râșcani (commercial cargo and chartered services) 2 78 km Free International Airport Mărculești, Florești (cargo) 3 224 km Chișinău International Airport (passenger/cargo)
Railway	Cargo and passengers railway route: Ocniţa-Bălţi-Chişinău Railway Route (western part of the city) Stations: 1. Donduşeni; 2. Tîrnova.
European Road	E583 – European Route România (Sculeni)-Moldova-Ukraine (Moghiliov); Moldova: • R 16: Sculeni (End of concurrency with E58) – Răuțel • M5 (M14): Răuțel – Bălți – Edineț • R 8: Edineț – Otaci In Dondușeni district crossing localities: Rediul Mare, Corbu, Climăuți, Moșana, Briceni village.
National roads	 R8 Edineţ - Otaci, border with Ukraine; R8.1 R8 - Arioneşti - R14; R9: R14 - Şoldăneşti - R20; R12: R8 - Donduşeni - Drochia - Pelinia - M5; R12.1 The access road to the Donduşeni city.
Port	407km Free International Giurgiulești Port
Utilities	
Gas	YES
Electricity	YES
Water Supply	YES
Sewerage system	YES
Telecommu- nication	YES

Distance to border crossing points, km

Type of BCP	Location	Distance, km	Border Crossing Point
	North	33	Ocnița - Sokireanî (Ukraine)
	North	83	Larga (Briceni) - Kelmenţî (Ukraine)
Railway	North-East	3	Vălcineț - Mohyliv - Podilskyi (Ukraine)
Crossing	South	413	Giurgiuleşti - Reni (Ukraine)
Points	South	386	Giurgiuleşti - Galaţi (România)
	West	148	Ungheni - Iași (România)
	North-West	101	Criva - Mamaliga (Ukraine)
	North	33	Otaci - Mohyliv - Podilskyi (Ukraine)
	North	33	Ocnița - Sokireanî (Ukraine)
	North	3	Larga (Briceni) - Kelmenţî (Ukraine)
	North	66	Briceni-Rossoșanî (Ukraine)
Road	South-East	306	Pervomaisc - Kuciurgan (Ukraine)
Crossing	South-East	339	Tudora - Starokazacie (Ukraine)
Points	South	413	Giurgiuleşti - Reni (Ukraine)
	South	386	Giurgiuleşti - Galaţi (România)
	West	75	Costești - Stânca (Romania)
	West	132	Sculeni - Sculeni (Romania)
	West	236	Leușeni - Albița (Romania)
	North-East	101	Criva - Mamaliga (Ukraine)



Greenfield and brownfield locations. Short descriptions.

Free Economic Zones

Free Economic Zones

No Free Economic Zones in the district.

The closest ones:

35 km - The free economic zone "Otaci-Business from Otaci (Ocnita) was established in 1999 for a period of 25 years, on a 32,17ha area, consisting of 2 subzones, with 12 residents. The production potential is currently used only at the level of 10-30%. Possible use (Destination): production of plastic packaging and the manufacture of garments, furniture manufacturing, foreign trade, wood and sand processing, biofuel production, etc.

Residents: ISC Steel Suct Structuri (manufacture of metal structures and carpentry for construction), AIK Petroleum (wholesale of solid, liquid and gaseous fuels and derived products), Trade Log (storage activities), SRL ZERATUS PRIM (Manufacture of



crude oil products), UZINA EXPERIMENTALA SA REZONANTA (manufacture of builders' carpentry and joinery), BP RAFINARIE (wholesale of solid, liquid and gaseous fuels and derived products), SRL TERMOLEMN (sawmills and planing of wood), SRL ECOCHIM-GRUP (manufacture of other basic organic chemicals).

- 2. 75 km Free Economic Zone Bălți (www.zelb.md) was established in 2010 for a period of 25 years. It hosts 78 residents in 18 subzones with a total area of circa 286,42 ha, namely:
 - 1. Bălți Municipality (3 subzones 104,9 ha);
 - 2. Străseni Municipality (5 subzones 56,5 ha);

 - 5. Cahul Municipality (2 subzones 40,4 ha);

 - 8. Albinețul Vechi the Village (1,5 ha);
 - 10. Chişinău Municipality (2 subzones 18,0 ha);
 - 11. Pârâta village, Dubăsari district (11,02 ha).

Residents: Dräxlmaier Automotive, Gebauer & Griller, SEBN Sumitomo Electric Bordnetze, Sammy Cablaggi / Kablem, and Coroplast Harness Technology. FEZ "Bălți" has 4 subzones located in NDR, 3 in Bălți municipality and one in Fălesti...

3. 78 km - The Mărculești Free International Airport Special Status Area (MFIA) airport with a dual-purpose airfield (military and civil) passenger and freight international transportation, is situated in Florești having a total area of 265 ha. The status of FEZ was established in 2008 for a period of 25 years.

Possible use (Destination): Providing ground handling services and air transport; wholesale trade, except for goods excluded from the civil circuit; industrial production of goods; processing agri-food production; sorting, packaging, marking and other similar operations with goods transited through the Free Airport.

Residents: State Enterprise "Mărculesti International Airport", "Malaga Maintenance Centre", "Aim Air", "Valan International Cargo Charter" Joint Venture LLC, "Aim Helicopter Plant", "Aim Handling", "Tehavia", "Aeroport Service", "Alanar-Grup".

- 4. 145 km Free Economic Zone Ungheni was created in 2002 for a 42 years period, consists 12 subzones with a total area of 145,2 ha (public and private owned) in:
 - 1. Ungheni Municipality (4 subzones 49,57 ha);
 - 2. Zagarancea village (2 subzones 14,60 ha);
 - 3. Soroca Municipality (2 subzones 20,62 ha);
 - 4. Hînceşti Municipality (1,99 ha);
 - 5. Nisporeni city (2 subzones 26,11 ha);
 - 6. Călărași City, Tuzara village (32,27 ha).

Possible use (Destination): industrial production; sorting, packing, marking and other similar operations with goods in transit; foreign trade; other auxiliary activities, such as utilities, warehousing, construction, catering, etc.

Residents: Lear Corporation (production of covers for cars, Netherlands), Cabling Integration System (manufacture of electronic cables, France), Euro Yarns LTD (manufacture of synthetic fibers, Belgium), Sarco Engineering (services on construction and repair), local companies from textile industry (Covoare-Ungheni, Filatura Ungheni, Alpha Omega Confexim, Carpeta MD, Covoare-Lux, Moldabela Trade etc).

Industrial Parks	No Industrial Parks in the district. The closest ones: 1. 28 km - Industrial park "Bioenergagro" is situated in Tarigrad, Drochia District. Destination (possible use): gas production from biomass; 2. 38 km - Industrial park "Răut" is located in Bălți Destination (possible use): machinery and equipment production, electrical and electronic equipment manufacture. 3. 73 km - "Răut" Industrial park is located in Bălți. Destination (possible use): machinery and equipment production, electrical and electronic equipment manufacture.
Business incubators	No Business Incubators in the district. The closest ones: 1. 64 km - Business incubator Sângerei; 2. 100 km - Business incubator Soroca.
Multifunctional Platforms	MIP Donduşeni Location: For the location of MIP Donduşeni, there has been allocated an area of 7,50 ha outside the locality (with possible extension of 16,9 ha), with the cadastral no. 3401114.328. Infrastructure: • MIP administration building - 100 m²; • Land fencing - 1 115 m; • MIP entry guard point; • Road infrastructure for MIP territory, including parking - 6 670,8 m²; • Pedestrian lanes - 2 550,4 m²; • Landscaping - 5 716,5 m²; • Wastewater and rainwater treatment plants. Distances to the city utilities' connection points are: • Aqueduct - located at a distance of 630 m; • 10kw electricity hub - located at 600 m; • Medium pressure gas pipeline - located at 7 m; • Domestic sewage networks -1 040,0 m. Identified fields of activity: • Production of cardboard packaging; • Production of pipes, chimneys and stainless-steel equipment; • Production of pallets and lighters; • Manufacturing compound feed for animals; • Packaging agri-food products; • Freezing fruits and vegetables; • Controlled thermal preservation of agricultural products; • Production of natural fruit and vegetable juices. Access to over 50 % of the district population within the 10km radius of the city Donduşeni (Donduşeni town, Donduşeni village, Plop village, Climăuți village, Corbu village, Țaul village, Tîrnova village).
Other relevant locations	 Greenfield – 15-25 ha, located Indepenței str., Dondușeni city (access to railway (1,7 km), all key utilities available); Greenfield – 2,0 ha, located on D. Cantemir str., Dondușeni city, Former Meat Processing Factory (immediate access to railway, all key utilities available); Greenfield –1,1 ha, located on Comarova str., Dondușeni city, (immediate access to railway, all key utilities available); Greenfield – 4 ha, near SA "Red Nord", Dondușeni city, (access to railway (2,7 km), all key utilities available, despite sewerage);



- 5. Buildings and the related land area of the former meat plant SRL,,Climăuțanul "S.C. (immediate access to railway, all key utilities available);
- **6.** Former Donduşeni sugar factory located in the city Donduşeni (immediate access to railway, all key utilities available, despite gas), it includes;
 - **1.** Buildings and related land intended for the processing of sugar beet and the production of sugar;
 - **2.** The building of the former mini-cannery for fruits and vegetables;
 - Land and buildings for storage of packaging belonging to the mini-factory canned fruits and vegetables;
 - **4.** Free land for construction predestined for storing sugar beet 17.5 ha (not used by proper destination approx. 40 years)
- **7.** Residential building 60 apartments, located on D. Cantemir str., 79, is a private unfinished property (close to railway station (1,5 km), all key utilities available in 100m distance)

Why to invest, investment incentives

Almost 42K resident population, 58 % of working age;

Donduseni district is registering one of the most competitive average salary in the NDR, amounting about 281 EUR per month, which is 9% less than the average level;

Key transport infrastructure in place (good road and railway connectivity between the district localities and other NDR district centers);

A key Multifunctional Platform will be created in near future with a total are of 7,5 Ha for fruit and vegetable processing & storage & packing industry, production of pipes, chimneys and stainless-steel equipment and manufacturing compound feed for animals;

Key utilities available all around the district;

The district holds the 5th position in the NDR by total exported value of goods;

Is one of the <u>leading NDR</u> district in sugar beet production and rape growing (2nd), also an important player in meat production, including poultry in NDR;

Donduşeni has the lowest level of industrialization in the NDR, both by no. of companies in manufacturing industry (1,4% in NDR) and their total turnover (0,2% in NDR);

Is home rdistrict` for Horticulture and Agricultural Excellence Center and a vocational school preparing basic Electromechanical technicians.

Business environment

Review of major business actors within the district (both private and public), by turnover and employment Economic activity in the District

Year	Total enterprises	Total number of employees	Turnover (M EUR)	Profit (M EUR)	Total export (M EUR)	Investments fixed assets (M EUR)	Remuneration fund (M EUR)	Monthly average salary (EUR)
2016	205	3 181	64,5	3,4	1,1	-	7,2	192.7
2017	211	3 194	62,4	5,2	0,4	6,4	7,4	209.2
2018	187	2 222	54,6	2,8	5,1	7,3	4,6	243.4
2019	202	2 349	58,1	4,6	5,4	4,9	5,9	281.7
2020	204	2 122	59,3	(0,9)	9,1	6,1	-	281.2

Top 10 major local private business actors by turnover, 2020

Company Name	Location	Turnover (M EUR)	Field of activity
CLIMAUTANUL-AGRO	Donduseni, Climauti	7,7	Growing of cereals (except rice), leguminous crops and oil seeds
CURTEA DACILOR	Donduseni, Climauti	4,0	Wholesale of grain, unmanufactured tobacco, seeds and animal feeds
FRUCT-LAINE	Donduseni, Pocrovca	3,0	Cultivation of seeds and stone fruits
"AVICOLA-TEOVERA"	Donduseni, Tirnova	2,6	Raising of poultry
FRIGO-TERM	Donduseni, Pocrovca	2,5	Cultivation of seeds and stone fruits
RECOM-GRUP	Donduseni, Elizavetovca	2,5	Wholesale of grain, unmanufactured tobacco, seeds and animal feeds
POCROVEXPORTFRUCT	Donduseni, Pocrovca	2,2	Wholesale of fruit and vegetables
SCORPION-MATRENCIUC	Donduseni, str. Florilor, 1	2,1	Retail sale in non-specialized stores with food, beverages or tobacco predominating
ROM-CRIS	Donduseni, Tirnova	1,9	Raising of poultry
CUBVAS-AGRO	Donduseni, str. Vieru Igor, 16	1,7	Growing of cereals (except rice), leguminous crops and oil seeds

Top major foreign private business actors by turnover, 2020

Company Name	Location	Turnover (M EUR)	Field of activity
ELIT-TEHNICA	Donduseni, Tirnova	2,7	Wholesale of agricultural machinery, equipment and supplies
AGROELIT	Donduseni, Tirnova	1,6	Growing of cereals (except rice), leguminous crops and oil seeds
AGROCHIM PLUS	Donduseni, Pocrovca	1,4	Wholesale of chemicals
REDIAGRO	Donduseni, Tirnova	1,2	Raising of poultry
DONDSERVICE	Donduseni, str. Komarov Vl., 18	0,1	Rental and operation of own or leased real estat

Top 10 major public institutions by turnover, 2020

Company Name	Location	Turnover (M EUR)	Field of activity
SPITALUL RAIONAL DONDUSENI	Donduseni, str. Eminescu Mihai, 26/1	1,2	Hospital care activities
CENTRUL DE SANATATE DONDUSENI	Donduseni, str. Eminescu Mihai, 26/1	1,0	General hospital care activities
CENTRUL DE EXCELENTA IN HORTICULTURA SI TEHNOLOGII AGRICOLE DIN TAUL	Donduseni, Taul	0,5	Excellence Centre In Horticulture And Agricultural Technologies
CENTRUL DE SANATATE TAUL	Donduseni, Taul	0,3	General hospital care activities
APA-CANAL DONDUSENI	Donduseni, str. Independentei, 27	0,2	Water capture, treatment and distribution
SCOALA PROFESIONALA S. CORBU, DONDUSENI	Donduseni, village Corbu	0,2	Secondary, technical vocational education
CENTRUL STOMATOLOGIC RAIONAL DONDUSENI			Dental care activities
SERVICII CERNOLEUCA	Donduseni, Cernoleuca	0,01	Water capture, treatment and distribution
TIRNOVEANCA	Donduseni, Tirnova, str. Stefan Voda, 32	0,01	Water capture, treatment and distribution
APA POTABILA	Donduseni	0,01	Water capture, treatment and distribut

Top 10 major business actors by export, 2020

Company Name	Location	Type of property	Total export value (M EUR)	Field of activity
FRUCT-LAINE	Donduseni, Pocrovca	Private local	3,0	Cultivation of seeds and stone fruits
FRIGO-TERM	Donduseni, Pocrovca	Private local	2,5	Cultivation of seeds and stone fruits
RECOM-GRUP	Donduseni, Elizavetovca	Private local	2,0	Wholesale of grain, unmanufactured tobacco, seeds and animal feeds
ROM-CRIS	Donduseni, Tirnova	Private local	0,5	Breeding birds
CURTEA DACILOR	Donduseni, Climauti	Private local	0,5	Wholesale of grain, unmanufactured tobacco, seeds and animal feeds
PRIMA-NICATIM	Donduseni, Pocrovca	Private local	0,3	Cultivation of seeds and stone fruits
FEDARGAVA	Donduseni, str. Corbului, 29	Private local	0,2	Cultivation of seeds and stone fruits
RV-BUSINESS	Donduseni, Arionesti	Private local	0,1	Wholesale of grain, unmanufactured tobacco, seeds and animal feeds
X – GRUP	Donduseni, Pocrovca	Private local	0,03	Warehousing and storage
ROSE LINE	Donduseni, Taul	Private local	0,02	Growing of other tree and bush fruits and nuts

Dominant branches of industry by total revenues, 2020

Industry branch name	Revenues (M EUR)	No of companies	No of employees
· · · · · · · · · · · · · · · · · · ·			
Growing of cereals (except rice), leguminous crops and oil seeds	19,0	85	643
Wholesale of grain, unmanufactured tobacco, seeds and animal feeds	8,0	8	59
Cultivation of seeds and stone fruits	7,2	27	95
Raising of poultry	6,1	5	265
Manufacture of milling products	3,2	1	20
Other retail sale in non-specialised stores	3,1	14	106
Wholesale of fruit and vegetables	3,1	5	36
Wholesale of agricultural machinery, equipment and supplies	2,7	1	24
Wholesale of meat and meat products	1,7	2	23
Wholesale of chemicals	1,5	2	5
General medical care activities	1,3	2	190
Hospital care activities	1,2	1	210
Manufacture of wooden containers or packaging products	1,0	2	12
Restaurants and mobile food service activities	1,0	2	23
Electricity production	0,7	1	2
Retail sale of furniture, lighting equipment and other household articles			
in specialised stores	0,6	3	19
Wholesale trade of motor vehicle parts and accessories	0,6	2	13
Retail sale in non-specialised stores with food, beverages			
or tobacco predominating	0,5	19	26
Post-secondary non-tertiary education	0,5	1	83
Wholesale of wood, construction materials and sanitary equipment	0,5	6	27

Dominant branches of industry by number of companies, 2020

Industry branch name	No of companies	Turnover (M EUR)
Growing of cereals (except rice), leguminous crops and oil seeds	85	19,0
Cultivation of seeds and stone fruits	27	7,1
Retail sale in non-specialised stores with food, beverages or tobacco predominating	19	0,5
Other retail sale in non-specialised stores	14	3,1
Wholesale of grain, unmanufactured tobacco, seeds and animal feeds	8	8,1
Wholesale of wood, construction materials and sanitary equipment	6	0,5
Raising of poultry	5	6,1
Wholesale of fruit and vegetables	5	3,1
Water capture, treatment and distribution	5	0,2
Growing of vegetables and melons, roots and tubers	4	0,4
Retail sale of furniture, lighting equipment and other household articles in specialised stores	3	0,6
General medical care activities	3	0,2
Road freight service	3	0,1
Hairdressing and other beauty treatment	3	0,1
Maintenance and repair of motor vehicles	3	0,03
Business and other management consultancy activities	3	0,01
Wholesale of chemicals	2	1,5
Manufacture of wooden containers or packaging products	2	1,0
Other transportation support activities	2	0,3
Rental and operation of own or leased real estate	2	0,1

Number of employed persons by type of entities (public / private)

Year	No of co	mpanies	No of em	ployees
	PUBLIC	PRIVATE	PUBLIC	PRIVATE
2016	5	239	1 397	2 205
2017	18	248	1 437	2 160
2018	17	233	569	1 978
2019	19	253	660	2 018
2020	10	194	594	1 528

Information on the economical historical background, lost or almost lost industries but with potential to be rehabilitated, past specializations etc. In 1957, the sugar factory with a processing capacity of 2 100 tons of beets per day, the first industrial enterprise in the city, was put into operation. In the 70's the foundation of the meat plant was established.

Production of main industrial products

Industrial products	2016	2017	2018	2019	2020
Feed ready for animal feed, tons	3 265,7	2 659,0	2 887,0	3 247,0	2 983,5
Flour, tons	151,0	429,1	108,0	1 820,5	2 106,0
Meat, including poultry, tons	210,0	289,6	1 020,3	1 124,1	1 499,8
Bread and bakery products, tons	377,2	376,0	383,0	222,0	352,0
Confectionery, tons	0,5	0,7	1,6	1,9	1,5

Available resources of agricultural production (yearly harvest in tons)

Agricultural crops	2016	2017	2018	2019	2020
Sugar beet	109 933,7	170 572,5	179 317,6	122 339,5	70 157,0
o .	· ·	-	· ·	-	
Wheat - total (winter and spring)	30 569,9	31 964,5	27 962,7	35 445,4	15 750,0
Sunflower	10 151,8	11 755,4	12 764,8	1 247,9	9 827,0
Grain maize	14 912,7	29 971,6	28 785,7	31 771,7	5 293,5
Rape - total (winter and spring)	745,3	4 166,6	1 515,8	1 297,0	3 217,3
Barley - total (winter and spring)	4 348,6	7 713,6	2 964,4	5 047,5	2 705,9
Soy	6 230,8	4 713,3	3 645,7	5 857,0	1 907,9
Corn for silage, green mass and hay	1759,8	135,9	2 016,5	981,2	1309,6
Field vegetables	437,7	636,6	1 903,7	1 224,2	952,3
Leguminous crops - total	116,2	1 351,0	1700,4	508,2	323,3

TOP 10 employers, 2020

Company Name	Location	Type of property	No of employees	Field of activity
SPITALUL RAIONAL DONDUSENI	Donduseni, str. Eminescu Mihai, 26/1	Public	210	Hospital care activities
CLIMAUTANUL-AGRO	Donduseni, Climauti	Privat local	160	Growing of cereals (except rice), leguminous crops and oil seeds
CENTRUL DE SANATATE DONDUSENI	Donduseni, str. Eminescu Mihai, 26/1	Public	121	General hospital care activities
AVICOLA-TEOVERA	Donduseni, Tirnova	Privat local	109	Raising of poultry
CENTRUL DE EXCELENTA IN HORTICULTURA SI TEHNOLOGII AGRICOLE DIN TAUL	Donduseni, Taul	Public	83	Excellence Centre In Horticulture and Agricultural Technologies
ROM-CRIS	Donduseni, Tirnova	Privat local	81	Raising of poultry
CENTRUL DE SANATATE TAUL	Donduseni, Taul	Public	69	General hospital care activities
REDIAGRO	Donduseni, Tirnova	Joint Venture	57	Raising of poultry
AGROELIT	Donduseni, Tirnova	Joint Venture	54	Growing of cereals (except rice), leguminous crops and oil seeds
SCORPION-MATRENCIUC	Donduseni, str. Florilor, 1	Privat local	52	Retail sale in non-specialized stores with food, beverages or tobacco predominating

Animal livestock, capita at 1st January

Species of animals	2017	2018	2019	2020	2021
Sheep and goats	9 436	7 818	7 084	4 917	4 969
Rabbits	7 216	6 802	6 340	5 548	4 464
Families of bee-pieces	3 339	3 275	3 540	2 963	3 119
Swine	5 801	4 557	4 064	3 489	3 059
Cattle	6 319	5 507	3 865	3 156	3 048
cows	5 013	4 730	3 625	2 710	2 512
Cabaline	910	796	743	527	464

Transport of good and passengers

	_				
Transport type	2016	2017	2018	2019	2020
Transport of goods, thousand tons	350,5	277,8	348,2	300,3	320,0
Transport of passengers, thousand passengers	187,6	190,3	172,0	165,7	78,5





Investment in long term assets, M EUR

Year	Investments in long term tangible and intangible assets, total	Intangible assets	Tangible assets	dwellingsx residential buildings)	non- residential buildings	engineering structures	machinery and equipment	.transport means	other tangible assets
22017	6,4	0,00	6,4	0,1	1,1	1,2	3,0	0,5	0,5
2018	7,3	0,00	7,3	0,1	1,3	1,1	3,8	0,3	0,6
2019	4,9	0,00	4,9	0,1	0,5	0,9	2,1	0,2	1,1
2020	6,1	0,01	6,1	0,1	1,2	1,7	2,1	0,3	0,6

Total district population by age and gender, inhabitants

District population	2016	2017	2018	Share in total district population, 2018 (%)
TOTAL	42 474	42 098	41 719	
Males Females	19 927 22 547	19 799 22 299	19 618 22 101	47,0% 53,0%
Under working age (0-15)				16,0%
Males Females	3 432 3 248	3 433 3 240	3 409 3 250	8,2% 7,8%
Of working age (16-56/61)				57,8%
Males Females	13 106 11 735	12 985 11 509	12 821 11 288	30,7% 27,1%
Over working age (57/62+)				26,2%
Males Females	3 389 7 564	3 381 7 550	3 388 7 563	8,1% 18,1%

Number of employed persons Employed population by economic activities, 2019-2020

	2019	2020
Economic activities – Total	2 349	2 122
A Agriculture, forestry and fishing	1 015	949
Q Human health and social work activities	479	410
G Wholesale and retail trade; repair of motor vehicles and motorcycles	387	390
P Education	52	132
H Transportation and storage	78	60
E Water supply; sewerage, waste management and remediation activities	77	55
C Manufacturing	163	41
I Accommodation and food service activities	32	28
L Real estate activities	27	26
F Construction	11	9
M Professional, scientific and technical activities	9	7
N Administrative and support service activities	5	7
S Other service activities	9	6
D Electricity, gas, steam and air conditioning supply	5	2

Qualification structure, total NDR, thousand persons

		2019	2020
Active	Level of education - total	271,7	261,5
	Higher	48,4	54,7
	Secondary specialized	45,0	42,0
	Secondary professional	63,4	58,2
	Secondary school	55,8	50,2
	Gymnasium	56,6	54,6
	Primary or no education	2,5	1,8
Employed	Level of education - total	260,1	251,1
	Higher	47,7	53,9
	Secondary specialized	44,3	40,6
	Secondary professional	59,6	55,1
	Secondary school	53,3	48,4
	Gymnasium	53,0	51,7
	Primary or no education	2,2	1,4
Unemployed	Level of education - total	11,6	10,3
	Higher	0,7	0,8
	Secondary specialized	0,7	1,3
	Secondary professional	3,7	3,2
	Secondary school	2,5	1,8
	Gymnasium	3,6	3,0
	Primary or no education	0,4	0,4



TTTTT

Education and number of students by specialties

Vocational School

Institution	Specialization	Number of graduates (May 2021)
Vocational School,	Electrical fitter for repairing and maintenance of electrical equipment	7
Corbu village, Donduseni	Locksmith-electrician for repairing and maintenance of electrical equipment	24
	Electric and Gas welding workers	12
	Total	43

Donduseni

Singerei

Ungheni

Telene

Calarasi

Hince

Leov

Nisporeni

College

Institution	Specialization	Number of graduates (May 2021)
	Agronomy	17
Center of Excellence in	Accounting	15
Horticulture and	Vegetable and Fruit Growing	17
Agricultural Technologies, TAUL46	Safety of agri-food products	17
j, 10210	Total	66

The are no Universities and Colleges in Donduseni district.

Major cultural events

Cultural event	Date	Location	Description	Public holiday, yes/no
New Year	1 January	city/village		yes
Christmas	7-8 January	city/village		yes
International Women's Day	8 March	city/village		yes
Easter	April-May	city/village		yes
Parent's Day	April-May	city/village		yes
Labor Day	1 May	city/village		yes
Victory Day	9 May	city/village		yes
City Day	22 May	city	A public and religious holiday celebrating	yes
			the patron saint of the city.	
Expo – fair	June – July	city	The fair aims to support local producers.	no
"Summer in Donduşeni''				
Independence Day	27 August	city	Independence Day is a national holiday in	yes
			the Republic of Moldova commemorating	
			the Declaration of Independence of the	
	24.4		ountry, on August 27, 1991.	
National Language Day	31 August	city	The National Language Day is a national	yes
			holiday celebrating the proclamation of the	
			Romanian Language as the official language	
			of the state, on August 31,1989.	
"Toamna de aur'' Exhibition	September	city	The exhibition aims to support local producers.	no
"Gustul Nordului'' Traditional	October	villageno	Food Festival	
Christmas	25 December	city/village		yes

Cost of utilities in district center

Utility	Unit value	Cost per unit value (EUR)	
Electricity	Kw/h	· 6; 10 kV - 0,09	
		· 0,4 kV- 0,13	
Water & sewerage	m3	∙1,94	
		∙1,69	
Gas	1000 m3	· high pressure 616,4 · medium pressure 632,6 · low pressure 714,4	
Telephone landline	Monthly fee/local unlimited	7,6	
Internet		14,71 (20 Mbps)- 353,07 (1Gbps)	



Tourism, lesure and cultural infrastructure

The main tourist attractions:

- The main tourist attraction of Donduseni is the Taul Park, the largest dendrological park in Moldova is located in the middle of the village of Ţaul, about 200 km north of Chişinău and 5 km from Donduşeni.
- 2. Victor Dombrovski's mansion, with park.





Relevant contact details

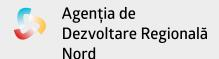
Institution/organization	Address	Contact person, position	Telephone	E-mail
Nord Regional Development Agency (ADR Nord)	Piața Vasile Alecsandri 8/a, Bălți municipality	Maria Prisacari, Director	+373 23161980	adrnord@adrnord.gov.md, adrnord@gmail.com
Council of Donduseni district	Independenței str. 47, Dondușeni city	Valentin Cebotari, President	+373 25122058	consiliul@donduseni.md
City Hall Dondușeni	Independenței str.49, Dondușeni city	Ivan Belciug, Mayor	+373 25122203 +373 25122364 +373 25122205	primariadonduseni@mail.ru
Territorial Agency Dondușeni (CNAM)	M. Eminescu, str. 26, of. 23, Dondușeni city	Aurelia Zaplîtnîi coordinator expert	+373 25121257	at.nord@cnam.gov.md
National Social Insurance House (CNAS)	Komarov str.,12, Dondușeni city	Tatiana Botnariuc, Head of Division	+373 25121135	secretariat@cnas.gov.md
APA CANAL Dondușeni	Independenţei str., 27, Donduşeni city	lgor Luca, Administrator	+373 25124547 +373 25124740	apacanal.don@gmail.com
Donduşeni-GAZ Donduşeni city	Independenței str., 1, Director	Natalia Dolghieru,	+373 25121197	Dolghieru.natalia@edinet-gaz.md
RED NORD (Dondușeni Branch)	V. Alecsandri str., 102, Donduşeni city	Vasile Lupu, Chief Office	+373 25120200	anticamera@rednord.md

The data in this profile were collected from the NBS (Regional Statistics) https://statbank.statistica.md/PxWeb/ and are reflected according to the methodology presented on the link

https://statbank.statistica.md/Metodologie_ASA_teritorial.pdf:

Section 1.4. of the methodology refers to the fact that the administrative data sources "Present all the entities that keep records according to the simplified or complete double entry accounting system (over 50 thousand enterprises)".


14 15





Implemented by





Swiss Agency for Development and Cooperation SDC Agenția Elvețiană pentru Dezvoltare și Cooperare Швейцарское управление по развитию и сотрудничеству

